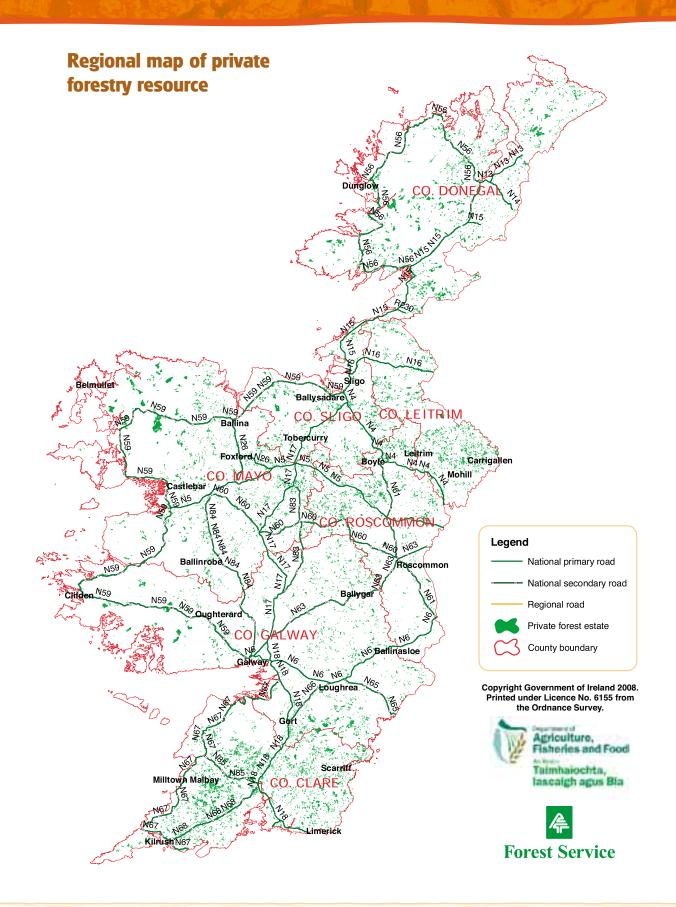
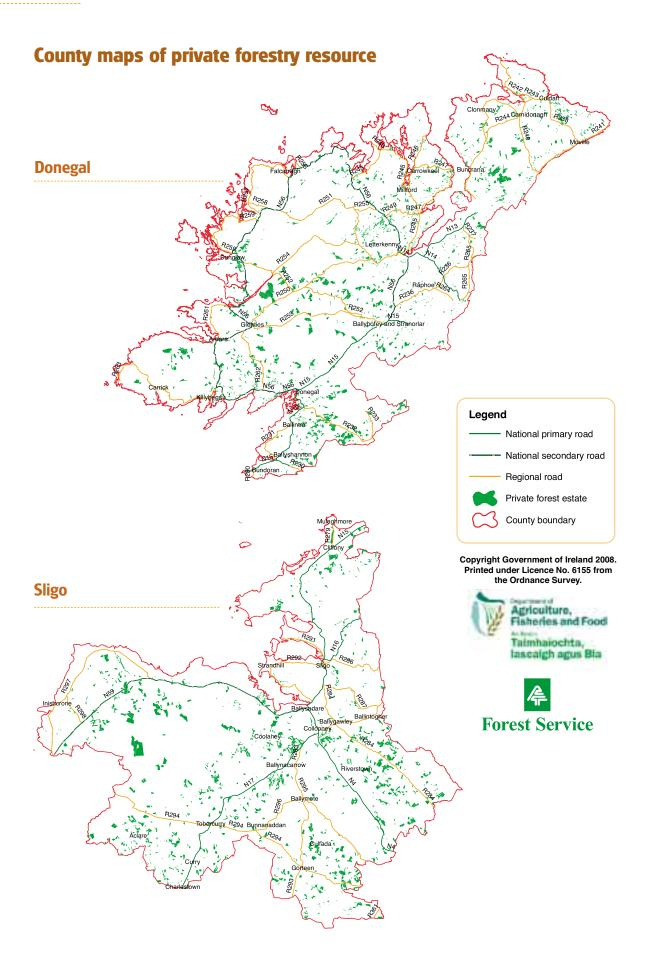
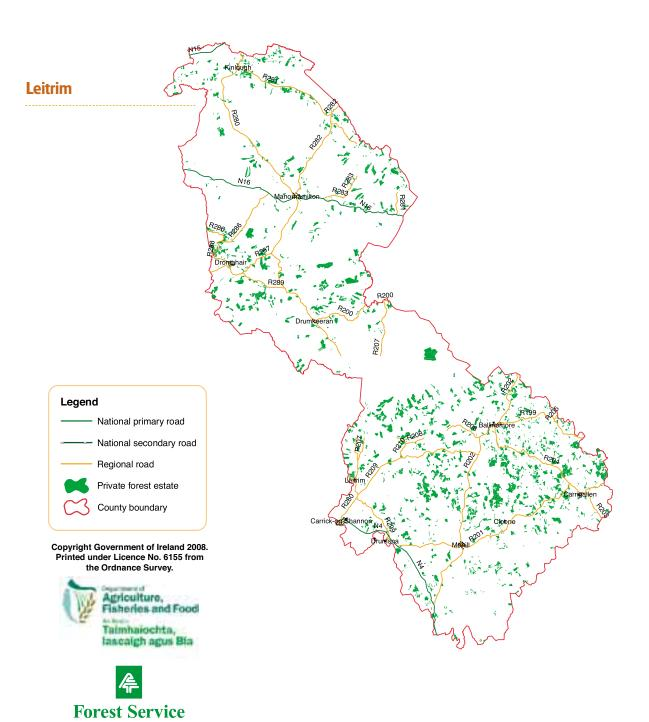
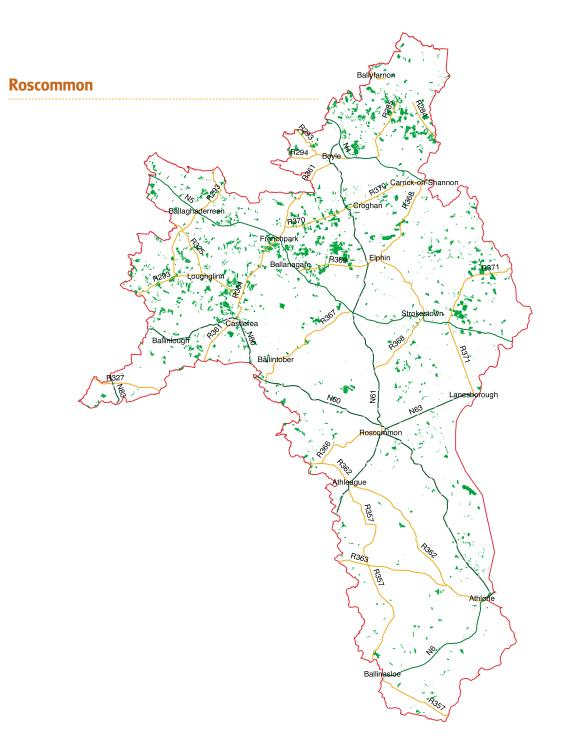
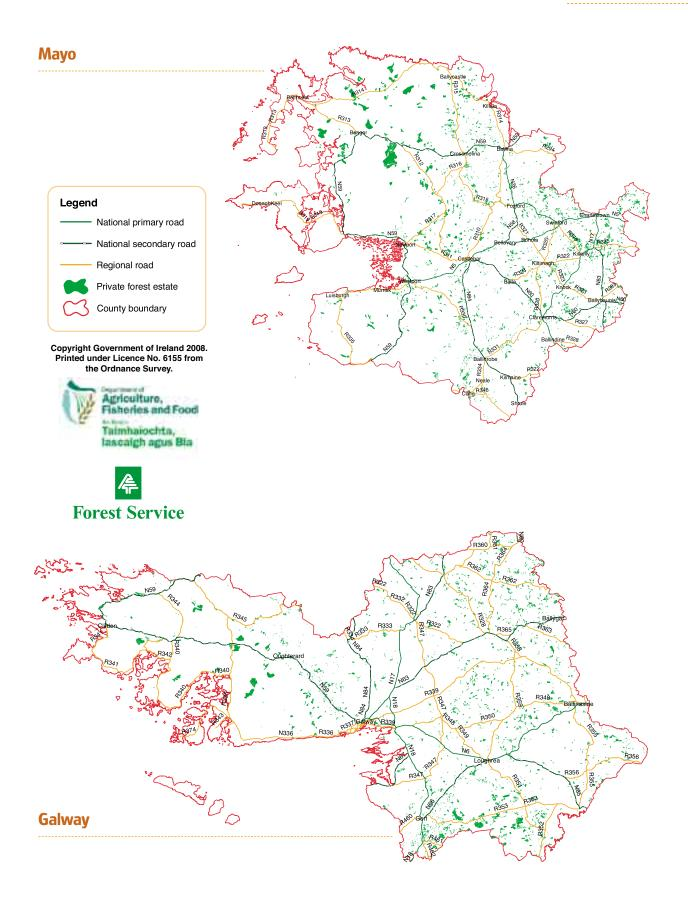
## **APPENDIX 1**

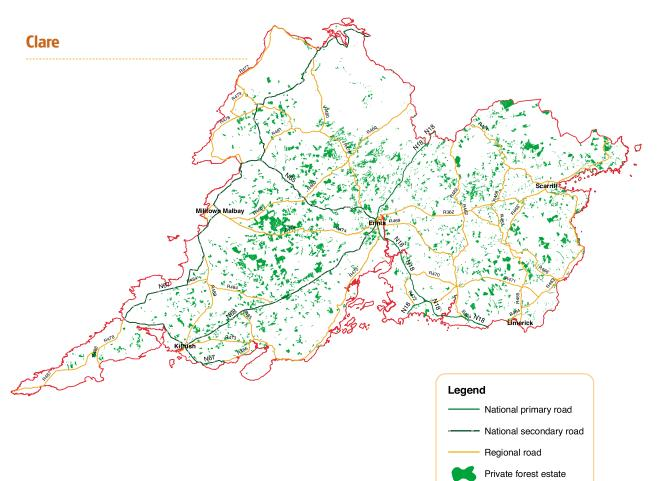












County boundary

Copyright Government of Ireland 2008. Printed under Licence No. 6155 from the Ordnance Survey.





Wood Energy Strategy and Action Plan 🍐 Growing the wood heat market in the Western Region